





19 May 2024

Jennifer Eberlein, Regional Forester U.S. Forest Service, Region 5

Sent via email to: objections-pacificsouthwest-regional-office@usda.gov

Re: "Community Protection - Central and West Slope Project Objection"

Dear Ms. Eberlein,

On behalf of the John Muir Project of Earth Island Institute (Lead Objector), Feather River Action!, and Plumas Forest Project, we are submitting this Objection on the Community Protection – Central and West Slope Project (Project) Decision #2 on the Plumas National Forest. The responsible official is Christopher Carlton, Forest Supervisor, Plumas National Forest. This Objection generally follows the substantive content of our comments on the Environmental Assessment for the Project, given that the draft decision and responses to comments do not meaningfully address or mitigate the concerns and legal violations that we raised.

For the reasons expressed below, we urge you to withdraw this project and redesign it to focus on defensible space pruning immediately adjacent to homes and key evacuation routes, while allowing prescribed fire and managed wildfire in forest wildlands instead of mechanical thinning. At a minimum, a project of this magnitude and gravity, with public safety at stake, and an admission by USFS that the Project would render 40% of suitable California spotted owl habitat unsuitable, an EIS must be prepared, not an EA. Moreover, an alternative that would involve (a) defensible space pruning within 200 feet or less from homes and other human structures, along with providing information to homeowners about simple steps they can take to

make their homes more fireproof (e.g., ember-proof vents), and (b) prescribed burning, with no prior tree removal, in the remainder of the Project area (if the Forest Service identifies some areas that are exceptions, and where the Forest Service's data and models indicate that prescribed fire alone, even in mild fire weather, would not result in overwhelmingly lower-intensity fire effects, then hand thinning could occur in such areas prior to prescribed burning). The EA and Responses to Comments admit that prescribed fire can be applied without prior thinning, and that prescribed fire alone is far less expensive than mechanical thinning plus slash burning. As we explain below, serious matters of public safety are at issue here, and the project as proposed would pursue an approach that will increase, not decrease, threats to communities from wildfires.

Our Objection could be resolved if the Forest Service modified the project decision to include only the following: (a) defensible space pruning within 200 feet or less from homes and other human structures, along with providing information to homeowners about simple steps they can take to make their homes more fireproof (e.g., ember-proof vents); and (b) prescribed burning alone, with no thinning or other tree removal, in the remainder of the Project area. If the Forest Service identifies some areas that are exceptions, and where the Forest Service's data and models indicate that prescribed fire alone, even in mild fire weather, would not result in overwhelmingly lower-intensity fire effects, then hand thinning could occur in such areas prior to prescribed burning.

The Responses to Comments Evidence a Failure to Take a Hard Look at Impacts, and the Forest Service Improperly Downplayed or Avoided Addressing Significant or Potentially Significant Impacts

(Page numbers listed below reference pages in the Forest Service's Response to Comments document)

Nowhere in the Response to Comments does the Forest Service address the evidence and maps submitted by JMP et al. showing that this very approach is a proven failure and has been associated with catastrophic losses of homes and lives in numerous communities in the northern Sierra Nevada in recent years due to wildfires.

Nowhere in the Response to Comments does the Forest Service address the very detailed and extensive comments and citations submitted by JMP et al. exposing the fundamental misrepresentations and falsehoods in the North et al. (2022) study upon which this project is largely predicated, including the fact, undisputed in the scientific literature, that North et al. (2022) is part of a pattern of Forest Service studies that have created a "falsification of the scientific record" on current versus historical forest densities and fire regimes. Nor did the Forest Service respond to the numerous studies, including Forest Service studies, submitted by JMP showing that thinning, ostensibly to reduce tree mortality from drought and bark beetles, kills far more trees and basal area than no thinning.

Page 6: USFS sidestepped our comment about harm to spotted owls from mechanical thinning and post-fire logging, improperly minimizing/downplaying impacts. This Forest Service non-

response basically amounts to saying that the agency thinks it is important to sell and remove many trees from the forest and that their position is that mechanical thinning does not harm spotted owls. This is directly contradicted by the evidence submitted by JMP et al., including the U.S. Fish and Wildlife Service's own proposal to list the California spotted owl under the ESA. What the evidence shows is that big fires have neutral or positive effects for spotted owls in the absence of post-fire logging, but post-fire logging dramatically reduces spotted owl populations, as does pre-fire thinning.

Page 13: Forest Service refuses to substantively respond to the findings of Campbell et al. (2012) and Bartowitz et al. (2022), and similar research, which found that mechanical thinning increases carbon emissions by threefold per acre relative to wildfire alone, and that mechanical thinning "causes a higher rate of tree mortality than wildfire." The Forest Service says "Literature is not relevant to this project." Forest Service references page 3.6-14 of the Final EA, claiming that it shows that the project would have a neutral to modestly beneficial impact on carbon emissions, but that page does not say that, and the Forest Service's estimates of carbon emissions on that page only take into account carbon emissions from prescribed fire and logging slash pile burning. It does not take into account the main source of carbon emissions from thinning, which is the burning of the mill residues that comprise most of the carbon in any given log that is hauled to a timber mill. Campbell et al. (2012) and Bartowitz et al. (2022) took this into account.

Page 17: Forest Service refuses to address the substantive findings of Platt et al. (2006)—that reducing forest canopy cover increases fire severity—by claiming that the study was conducted in forests in Colorado and therefore can be ignored. This is arbitrary and capricious, as the Final EA references and relies upon wildfire studies conducted in Colorado, e.g., Butler et al. (2004) and Page et al. (2013).

Page 18: Forest Service calls their own research, Countryman (1956), "misleading". That research found that reducing canopy cover increases temperatures and windflow, and creates a more fire-prone microclimate that leads to more intense and faster-moving wildfires. The response then admits that thinning can influence fire behavior but claims that such an impact would not be "substantial[]", referencing Estes (2012), which does not pertain to effects on temperatures, windspeeds or rate of wildfire spread. Forest Service provides no citations to this source. Forest Service also references Hardage (2022), but the Forest Service's response concealed the fact that Hardage et al. (2022, Table 3), a study by U.S. Forest Service scientists, found that windspeeds were 15 to 20 times higher in thinned forests relative to unthinned forests (https://www.frontiersin.org/articles/10.3389/ffgc.2022.898998/full?&utm_source=Email_to_authors_&utm_medium=Email&utm_content=T1_11.5e1_author&utm_campaign=Email_publication&field=&journalName=Frontiers_in_Forests_and_Global_Change&id=898998).

Page 20: Forest Service defensively refuses to acknowledge that independent research has found that the theoretical fire model they used, FlamMap, substantially overstates the potential for thinning to reduce crown fire behavior. Instead of candidly addressing this scientific criticism, the Forest Service states that FlamMap has been used in numerous studies, once again minimizing/downplaying adverse impacts regarding wildfire behavior and associated increased risks to public safety in nearby communities. Forest Service references some anecdotal "case studies" that it claims provide support to the notion that thinning reduces fire behavior but provides no citation.

Page 20: Forest Service's admits that clearcutting increases fire weather conditions at the ground level but their response conceals the key finding of its own research, Morris (1940), which found that partial cutting (i.e., thinning) also increased the fire weather conditions at the ground level relative to unmanaged mature forest. Forest Service's response misdirects and avoids addressing this finding by focusing on a different finding of Morris (1940), regarding clearcutting.

Page 21: Forest Service admits that thinning increases the rate of wildfire spread. This means that thinned forests would make fires reach communities faster, giving people less time to safely evacuate, as we saw tragically in Paradise. The Forest Service completely avoids this increased threat to public safety that would result from their Project.

Page 22: Forest Service's response dodges and conceals the primary finding of Hanson (2021), which was that mechanical thinning increased wildfire severity in the 2020 Creek fire.

Page 24: Forest Service's response refuses to acknowledge the findings of Bradley et al. (2016), the largest scientific analysis ever published regarding forest management and wildfire behavior. The study found that the more trees that are allowed to be removed from forests, the more intensely wildfires burn. The Forest Service's non-response defensively states that the Forest Service's discredited theoretical FlamMap model conveniently predicts reduced fire behavior in thinned forests.

Pages 26-27: In response to another commenter, the Forest Service claims that there is little to no controversy regarding the effectiveness of thinning followed by prescribed fire. Forest Service conceals the fact that JMP submitted numerous studies finding that thinning plus prescribed fire results in overall higher severity and tree mortality relative to no thinning (Hanson 2021, Hanson 2022, Baker and Hanson 2022, DellaSala et al. 2022, USFS 2022), and that the microclimate effects caused by removing trees will increase fire severity regardless of how or whether logging slash debris from thinning is treated (Countryman 1956). In fact, every single study that has specifically investigated this specific question has found that thinning kills significantly more trees than it prevents from being killed (Bartowitz et al. 2022, Hanson 2022, Baker and Hanson 2022, DellaSala et al. 2022).

Pages 29-30: In response to another commenter, the Forest Service refuses to meaningfully address the findings of Baker et al. (2023), which comprehensively documented a pervasive pattern of scientific misrepresentations and omissions by Forest Service studies regarding historical forest density and fire severity, finding that these Forest Service studies created a "falsification of the scientific record". Baker et al. (2023) is uncontested in the scientific literature, but the Forest Service's response is nothing more than a defensive and vitriolic personal attack that refuses to substantively and honestly address the findings of Baker et al. (2023).

Page 31: The Forest Service's response deceptively attempts to dodge the conclusion of the Forest Service's own former Chief, who stated that forest management projects claiming to curb wildfires do not merely remove small trees but also mature trees that comprise the forest canopy, and that the resulting forest canopy cover reduction can stimulate growth of seedlings and increase wildfire severity. Forest Service's response dodges this conclusion by dishonestly attempting to make a semantical distinction regarding the word "overstory", which was clearly being used by the Chief as a synonym for canopy cover. Nowhere did the Chief mention anything about the entire overstory being removed, as the Forest Service's response here deceptively implied as a way to avoid addressing the Chief's conclusion.

Page 37: The Forest Service admits, on p. 37 of their Response to Comments, that no tree removal is necessary prior to conducting prescribed fire, stating that "it is known that tree removal is not required before prescribed fire can be used." The EA also admits, in Table 3.8-1, that mechanical thinning plus pile burning is 3 to 9 times more expensive per acre than prescribed burning. This finding is further supported by the Forest Service's own scientists, in North et al. (2015), which USFS also ignored.

Page 38: Forest Service attempts to dodge the fact that thinning kills more trees than it prevents from being killed. The studies in question pertain to overall percent basal area mortality, which is a direct measure of percent tree mortality used by the Forest Service itself. Thinned forests had dramatically higher overall basal area mortality.

Page 39: Forest Service refuses to directly address the conclusion that thinning increases fire severity in a letter from over 200 scientists, claiming that this scientist letter can be ignored ostensibly because it is not a peer-reviewed scientific study. This is arbitrary and capricious because the Final EA contains numerous references to sources that are not independently peer-reviewed studies, including Forest Service technical reports and other sources with no independent peer-review.

Page 41: The Forest Service attempts to dismiss the findings of its own scientists in the Lesmeister et al. (2021) study, falsely claiming that this study can be dismissed ostensibly because it was conducted in a very different climate within wet forests. However, the study included both wet forests and dry ponderosa pine and mixed-conifer forests—like those of the project area—and found that lower-density forests burned more severely in both climatic conditions and forest type categories. JMP's comments even included a figure from Lesmeister et al. (2021) showing this. The great majority of the other studies making this conclusion were ignored in this response.

Page 48: Forest Service dismisses all evidence submitted by JMP and others, including Forest Service studies, about how to best protect communities from wildfire, falsely claiming that it is outside of the scope of the Forest Service's consideration and is only a private land issue. The Forest Service fails to acknowledge that many homes are within 100 feet of the national forest boundary and therefore the 100-foot defensible space zone extends on to the national forest.

Responses to Dr. J.P. O'Brien

Page 18: Forest Service disregards Dr. O'Brien's comments about the science finding that mechanical thinning exacerbates wildfire behavior by merely pointing to their hypothetical FlamMap model.

Responses to Plumas Forest Project

Page 27: PFP commented that the EA had an inadequate range of alternatives because they all mandate large areas of mechanical thinning, which will not stop fires and protect communities. The Forest Service's response dodges the comment.

Page 41: See comments above regarding USFS response to JMP on page 41 of the Responses to Comments.

Responses to Feather River Action! (in the second Response to Comments document)

Page 23: USFS cites Brodie et al. (2024) for the proposition that thinning is an effective wildfire management strategy to reduce tree mortality, but that study was misleading because it did not include tree mortality from thinning itself.

Page 27: USFS minimizes and avoids the central conclusion of the Campbell et al. (2012) study, which is that, even if we *assume* that thinning will reduce fire severity, it removes more tree carbon from the forest and dramatically increases carbon emissions into the atmosphere per acre relative to fire alone.

Page 37: USFS admits that the Project would convert 40% of suitable California spotted owl habitat to unsuitable. USFS attempts to justify this by assuming that a wildfire would convert 43% of suitable habitat to unsuitable. However, high-intensity fire patches are highly suitable foraging habitat for spotted owls, so long as they are not subjected to post-fire logging (e.g., Lee 2020, Hanson et al. 2021, USFS 2023), as USFS proposes to do on tens of thousands of acres in the Project area. This is discussed in detail in FRA!'s comments and John Muir Project's comments, and attachments, including the U.S. Fish and Wildlife Service's own ESA listing proposal for the California spotted owl.

Page 45: USFS cites Jones et al. (2020), admitting that California spotted owls actively forage in high-intensity fire areas, but claiming that they "rarely" do so farther than 100 meters into highintensity fire areas. USFS failed to acknowledge the very next sentence of the findings of Jones et al. (2020): "Spotted owls avoided areas that had experienced post-fire salvage logging". USFS proposes extensive post-fire logging in the Project, including areas within 100 meters of the high-intensity fire patch edge, as well as areas more than 100 meters into high-intensity fire patches. USFS also cites Kramer et al. (2021) for the proposition that spotted owls forage less deeper into the interior of larger high-intensity fire patches. However, neither that study nor Jones et al. (2020) took into account the fact that spotted owls nest in lower-intensity fire areas, and forage less as they get farther and farther away from the nest site, regardless of whether such more distant areas are in high-intensity fire patch interiors or in dense, old forest, as found in Bond et al. (2009) and as explained in Hanson et al. (2021). Thus, the Jones et al. (2020) and Kramer et al. (2021) studies are misleading because they do not account for distance from the nest site. Spotted owls also forage less into the interior of dense, old forests as distance increases from nest sites. Only Bond et al. (2009) accounted for distance from nest sites and they found that spotted owls preferentially select high-intensity fire areas up to 1500 meters away from nest sites, including in areas much more than 100 meters into the interiors of high-intensity fire patches.

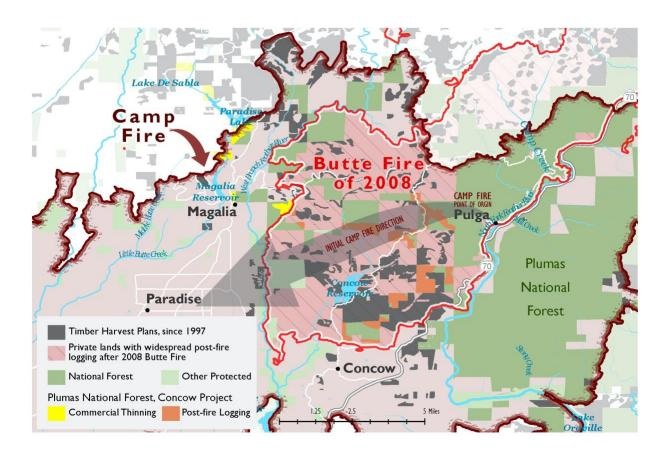
Pages 61-62: USFS attempts to evade and downplay the findings of Bond et al. (2009), discussed above.

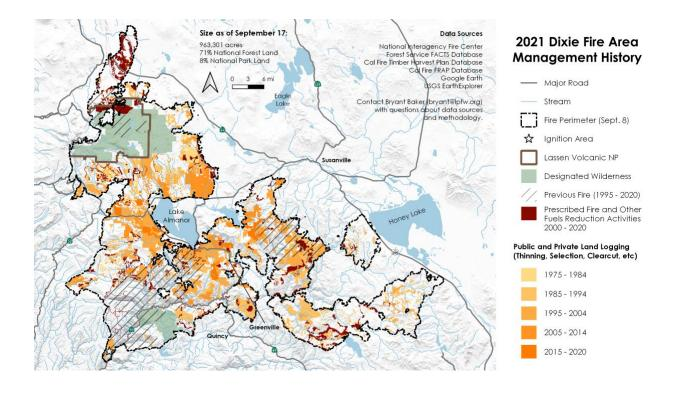
Page 66: USFS admits that considerable scientific evidence finds that thinning increases fire severity, but claims that thinning followed by prescribed burning is effective. However, USFS fails to address or acknowledge the large body of scientific evidence, including Forest Service studies, finding that thinning plus prescribed fire also increases wildfire rate of spread, intensity, and overall tree mortality. See below (these are the same studies submitted during the EA comment period, but the ones that specifically found that thinning-plus-burning increases fire spread, intensity, and overall tree mortality are specifically noted. USFS also improperly downplays and dodges science finding that thinning beyond about 100 feet from homes provides no additional protection from wildfire.

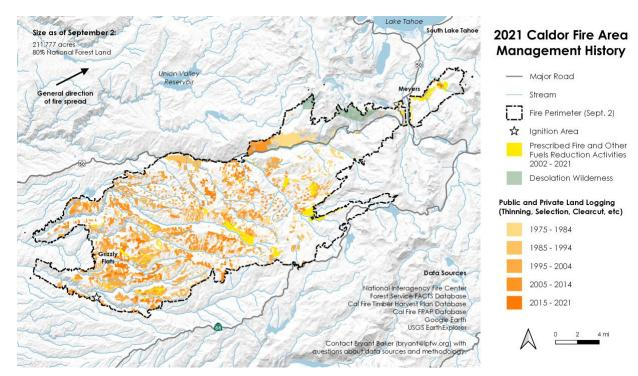
An EIS Must Be Prepared Due to Potential Significant Effects

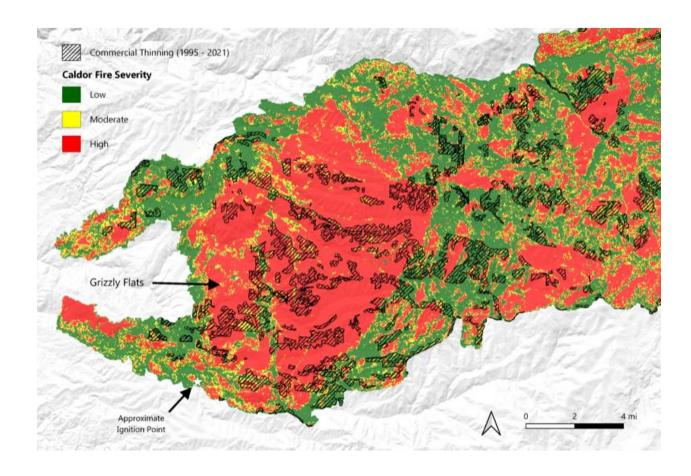
NEPA regulations indicate preparation of an EIS is warranted when there are likely to be significant effects to the environment and/or public safety. 40 CFR 1501.3(b).

The approach of this Project is the same approach that the Forest Service has pursued for many years, except this Project promotes this approach on a much bigger scale. In brief, it involves mechanical thinning and post-fire logging of vast forest areas distant from communities based on the claim that this will either directly stop fires from reaching towns or indirectly stop fires by making fires burn much more slowly and so much less intensely that fire suppression crews can easily halt the fire before it reaches a community. This approach is a proven failure, as we have seen in Paradise (Camp fire of 2018), Greenville (Dixie fire of 2021), Grizzly Flats (Caldor fire of 2021), and Berry Creek and Feather Falls (North Complex fire of 2020), among others. Please see the maps below showing large areas of thinning and other so-called fuel-reduction logging around towns that were largely destroyed by the Camp fire, Dixie fire, and Caldor fire, respectively.









An EIS must be prepared, given the highly controversial and highly uncertain nature of this project, in terms of potential fire effects to the forest and adjacent communities due to mechanical thinning that includes widespread removal of thousands of mature trees, and the potential for "thinning" and other logging to increase, not decrease, fire severity, based on science submitted here and as recognized by the Ninth Circuit Court of Appeals in the 2020 BARK v. U.S. Forest Service case, which was highly similar to the case here (https://scholar.google.com/scholar_case?case=8163889612711152072&q=BARK+v+forest+ser_vice&hl=en&as_sdt=2006). The Ninth Circuit's reasoning is included here:

First, the effects of the Project are highly controversial and uncertain, thus mandating the creation of an EIS. *See* 40 C.F.R. § 1508.27(b)(4) & (5) (listing relevant factors for whether an EIS is required, including if the project's effects are "highly controversial" and "highly uncertain"). The stated primary purpose of the CCR Project is to reduce the risk of wildfires and promote safe fire-suppression activities, but Appellants identify considerable scientific evidence showing that variable density thinning will not achieve this purpose. Considering both context and intensity, as required by 40 C.F.R. § 1508.27, this evidence raises substantial questions about the Project's environmental impact, and an EIS is required. *See*, *e.g.*, *Blackwood*, 161 F.3d at 1212; *Native Ecosystems Council*, 428 F.3d at 1238-39.

"A project is `highly controversial' if there is a `substantial dispute [about] the size, nature, or effect of the major Federal action rather than the existence of opposition to a use." <u>Native Ecosystems Council</u>, 428 F.3d at 1240 (alteration in original) (quoting <u>Blackwood</u>, 161 F.3d at 1212). "A substantial dispute exists when evidence ... casts serious doubt upon the reasonableness of an agency's conclusions." *In <u>Def. of Animals</u>*, 751 F.3d at 1069 (quoting <u>Babbitt</u>, 241 F.3d at 736). "[M]ere opposition alone is insufficient to support a finding of controversy." <u>WildEarth Guardians v. Provencio</u>, 923 F.3d 655, 673 (9th Cir. 2019).

The EA explained that the CCR Project will use "variable density thinning" to address wildfire concerns. "In variable density thinning, selected trees of all sizes ... would be removed." This process would assertedly make the treated areas "more resilient to perturbations such as ... large-scale high-intensity fire occurrence because of the reductions in total stand density." Variable density thinning will occur in the entire Project area.

Substantial expert opinion presented by the Appellants during the administrative process disputes the USFS's conclusion that thinning is helpful for fire suppression and safety. For example, Oregon Wild pointed out in its EA comments that "[f]uel treatments have a modest effect on fire behavior, and could even make fire worse instead of better." It averred that removing mature trees is especially likely to have a net negative effect on fire suppression. Importantly, the organization pointed to expert studies and research reviews that support this assertion.

Bark also raised this issue: "It is becoming more and more commonly accepted that reducing fuels does not consistently prevent large forest fires, and seldom significantly 871*871 reduces the outcome of these large fires," citing an article from Forest Ecology and Management. Bark also directed the USFS to a recent study published in The Open Forest Science Journal, which concluded that fuel treatments are unlikely to reduce fire severity and consequent impacts, because often the treated area is not affected by fire before the fuels return to normal levels. Bark further noted that, while "Bark discussed [during the scoping process] the studies that have found that fuel reduction may actually exacerbate fire severity in some cases as such projects leave behind combustible slash, open the forest canopy to create more ground-level biomass, and increase solar radiation which dries out the understory[,] [t]he EA did not discuss this information."

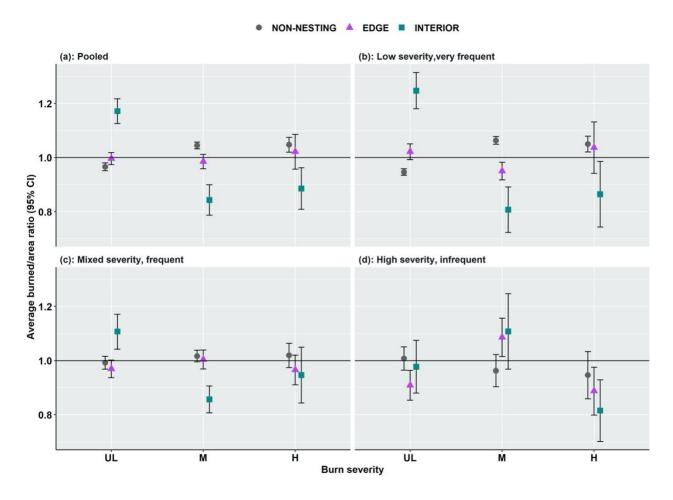
Oregon Wild also pointed out in its EA comments that fuel reduction does not necessarily suppress fire. Indeed, it asserted that "[s]ome fuel can actually help reduce fire, such as deciduous hardwoods that act as heat sinks (under some conditions), and dense canopy fuels that keep the forest cool and moist and help suppress the growth of surface and ladder fuels...." Oregon Wild cited more than ten expert sources supporting this view. Importantly, even the Fuels Specialist Report produced by the USFS itself noted that "reducing canopy cover can also have the effect of increasing [a fire's rate of spread] by allowing solar radiation to dry surface fuels, allowing finer fuels to grow on ... the forest floor, and reducing the impact of sheltering from wind the canopy provides."

The effects analysis in the EA did not engage with the considerable contrary scientific and expert opinion; it instead drew general conclusions such as that "[t]here are no negative effects to fuels from the Proposed Action treatments." Appellants thus have shown a substantial dispute about the effect of variable density thinning on fire suppression. Although it is not our role to assess the merits of whether variable density thinning is indeed effective in the project area to prevent fires, or to take sides in a battle of the experts, see Greenpeace Action v. Franklin, 14 F.3d 1324, 1333 (9th Cir. 1992), NEPA requires agencies to consider all important aspects of a problem. See WildEarth Guardians, 759 F.3d at 1069-70. Throughout the USFS's investigative process, Appellants pointed to numerous expert sources concluding that thinning activities do not improve fire outcomes. In its responses to these comments and in its finding of no significant impact, the USFS reiterated its conclusions about vegetation management but did not engage with the substantial body of research cited by Appellants. This dispute is of substantial consequence because variable density thinning is planned in the entire Project area, and fire management is a crucial issue that has wideranging ecological impacts and affects human life. When one factor alone raises "substantial questions" about whether an agency action will have a significant environmental effect, an EIS is warranted. See Ocean Advocates v. U.S. Army Corps of Eng'rs, 402 F.3d 846, 865 (9th Cir. 2005) ("We have held that one of [the NEPA intensity] factors may be sufficient to require preparation of an EIS in appropriate circumstances."). Thus, the USFS's decision not to prepare an EIS was arbitrary and capricious. See Blackwood, 161 F.3d at 1213 (holding that conflicting evidence on the effects of ecological intervention in post-fire landscapes made a proposed project highly uncertain, thus requiring an EIS).

We note that describing mixed-conifer and ponderosa pine forest as having frequent-fire low-severity regimes is outdated and misleading, as it is based on the now-discredited notion that fire return intervals from fire-scar studies are an accurate method to assess historical fire frequencies. Far more detailed and comprehensive analyses have determined that historical fire frequencies in dry forests of the western U.S., such as ponderosa pine and dry mixed-conifer forests, were about 39 years on average (e.g., Baker 2017), and actual fire frequencies (fire rotation) were about 4 times longer than the misleading fire return interval concept suggested (Crompton et al. 2022 Table 1).

What about the effect of mechanical thinning on wildfire severity in mixed-conifer and ponderosa pine forests? The Forest Service's own scientists (Lesmeister et al. 2021) recently conducted a massive, landmark 30-year study—a substantial portion of which was conducted in such forests—and found that, in these forest types (most frequent fire regime), the densest forests with the highest biomass, highest canopy cover, and highest tree densities, on average had lower wildfire severities when fires occurred when compared to more open, lower-density forests resulting from mechanical thinning and other logging operations (see Figure 4b from Lesmeister et al. 2021 below). The Forest Service scientists concluded that more open forests with lower biomass had higher fire severity, because the type of open, lower-biomass forests resulting from

thinning and other logging activities have "hotter, drier, and windier microclimates, and those conditions decrease dramatically over relatively short distances into the interior of older forests with multi-layer canopies and high tree density..."



(Figure 4 from Lesmeister et al. 2021—values above 1.0 are relatively more likely, and values below 1.0 are relatively less likely)

Notably, Lesmeister et al. (2021) made the same finding in their analysis of more mesic forests, including mesic mixed-conifer forests.

Other Forest Service scientists, in Lydersen et al. (2014), reported the following finding in the 257,000-acre Rim fire of 2013:

"Density of small to intermediate size trees (20–40 cm dbh in the analysis with all plots and both 40–60 cm and 60–80 cm dbh in the analysis excluding plots burned on a plume-dominated day) were also related to Rim Fire severity, with plots with a greater small tree density tending to burn with lower severity."

The very largest scientific analysis ever conducted in dry forests on the subject of tree removal and wildfire severity, Bradley et al. (2016), found that forests completely protected from tree removal had the lowest fire severity, while forests with some limited tree removal allowed had higher levels of fire severity, and forests with the fewest environmental protections and the most tree removal had the highest fire severity. The authors concluded the following:

"We found forests with higher levels of protection [from tree removal] had lower severity values even though they are generally identified as having the highest overall levels of biomass and fuel loading. Our results suggest a need to reconsider current overly simplistic assumptions about the relationship between forest protection and fire severity in fire management and policy."

Hanson (2021) made similar findings in dry forests in the approximately 380,000-acre Creek fire of 2020 in the southern Sierra Nevada, reporting that, based on the Forest Service's own data, forests with previous logging under the rubric of "fuel reduction"—specifically, mechanical thinning and post-fire logging—had overall higher fire severity than unmanaged forests.

More recently, scientists have begun looking at another key question regarding mechanical thinning and wildfire severity in dry forests, related to overall combined tree mortality from thinning itself and subsequent wildfire. These studies have consistently found that mechanical thinning kills more trees than it prevents from being killed in mature and old dry forests, including Hanson (2022) (pertaining to the Antelope fire of 2021 in northern California), Baker and Hanson (2022) (pertaining to the Caldor fire of 2021 in the northern Sierra Nevada), and DellaSala et al. (2022) (pertaining to the Wallow fire of 2011 in Arizona). Baker and Hanson (2022) explained why some studies have erroneously reported that mechanical thinning is effective as a wildfire management approach:

"Despite controversy regarding thinning, there is a body of scientific literature that suggests commercial thinning should be scaled up across western US forest landscapes as a wildfire management strategy. This raises an important question: what accounts for the discrepancy on this issue in the scientific literature? We believe several factors are likely to largely explain this discrepancy. First and foremost, because most previous research has not accounted for tree mortality from thinning itself, prior to the wildfire-related mortality, such research has underreported tree mortality in commercial thinning areas relative to unthinned forests. Second, some prior studies have not controlled for vegetation type, which can lead to a mismatch when comparing severity in thinned areas to the rest of the fire area given that thinning necessarily occurs in conifer forests but unthinned areas can include large expanses of non-conifer vegetation types that burn almost exclusively at high severity, such as grasslands and chaparral. Third, some research reporting effectiveness of commercial thinning in terms of reducing fire severity has been based on the subjective location of comparison sample points between thinned and adjacent unthinned forests. Fourth, reported results have often been based on theoretical models, which subsequent research has found to overestimate the effectiveness of thinning. Last, several case studies draw conclusions about the

effectiveness of thinning as a wildfire management strategy when the results of those studies do not support such a conclusion, as reviewed in DellaSala et al. (2022)." (internal citations omitted)

Finally, with regard to the common misconception that mature and old-growth stands are "overgrown", and have too many smaller trees relative to historical forests, Baker et al. (2023) meticulously documented the fact that this notion stems from a pattern of scientific omissions in studies funded by the Forest Service. This pattern of omissions of peer-reviewed, published reply articles, which refuted and discredited U.S. Forest Service response articles, created a "falsification" of the scientific record regarding historical forest density and fire regimes. The corrected record shows that historical forests were much denser on average than assumed by the Forest Service and were shaped by mixed-severity fire, not merely low-severity fire.

Below is a summary of numerous scientific sources, in chronological order, in key subject areas that implicate both the impacted environment as well as public safety. Key findings are quoted and/or summarized, and sources authored or co-authored by U.S. Forest Service scientists are indicated in bold.

The only effective way to protect homes from fire is home-hardening and defensible space pruning within 100 to 200 feet of homes or less.

Cohen, J.D. (**U.S. Forest Service**). 2000. Preventing disaster: home ignitability in the wildland-urban interface. Journal of Forestry 98: 15-21.

The only relevant zone to protect homes from wildland fire is within approximately 135 feet or less from each home—not out in wildland forests.

Gibbons P, van Bommel L, Gill MA, Cary GJ, Driscoll DA, Bradstock RA, Knight E, Moritz MA, Stephens SL, Lindenmayer DB (2012) Land management practices associated with house loss in wildfires. PLoS ONE **7**: Article e29212.

Defensible space pruning within less than 130 feet from homes was effective at protecting homes from wildfires, while vegetation management in remote wildlands was not. A modest additional benefit for home safety was provided by prescribed burning less than 500 meters (less than 1641 feet) from homes.

Syphard, A.D., T.J. Brennan, and J.E. Keeley. 2014. The role of defensible space for residential structure protection during wildfires. Intl. J. Wildland Fire 23: 1165-1175.

Vegetation management and removal beyond approximately 100 feet from homes provides no additional benefit in terms of protecting homes from wildfires.

Tree removal is not necessary prior to conducting prescribed fire as an additional community safety buffer.

Decades of scientific studies have proven that, even in the densest forests that have not experienced fire in many decades, prescribed fire can be applied without prior tree removal, as demonstrated in the following studies:

Knapp EE, Keeley JE, Ballenger EA, Brennan TJ. 2005. Fuel reduction and coarse woody debris dynamics with early season and late season prescribed fire in a Sierra Nevada mixed conifer forest. Forest Ecology and Management 208: 383–397.

Knapp, E.E., and Keeley, J.E. 2006. Heterogeneity in fire severity within early season and late season prescribed burns in a mixed-conifer forest. Int. J. Wildland Fire 15: 37–45.

Knapp, E.E., Schwilk, D.W., Kane, J.M., Keeley, J.E., 2007. Role of burning on initial understory vegetation response to prescribed fire in a mixed conifer forest. Canadian Journal of Forest Research 37: 11–22.

van Mantgem, P.J., A.C. Caprio, N.L. Stephenson, and A.J. Das. 2016. Does prescribed fire promote resistance to drought in low elevation forests of the Sierra Nevada, California, USA? Fire Ecology 12: 13-25.

van Mantgem, P.J., N.L. Stephenson, J.J. Battles, E.K. Knapp, and J.E. Keeley. 2011. Long-term effects of prescribed fire on mixed conifer forest structure in the Sierra Nevada, California. Forest Ecology and Management 261: 989–994.

A large and growing body of scientific evidence and opinion concludes that commercial thinning and other logging conducted under the guise of fuel reduction makes wildfires spread faster and/or burn more severely, and this puts nearby communities at greater risk.

Morris, W.G. (U.S. Forest Service). 1940. Fire weather on clearcut, partly cut, and virgin timber areas at Westfir, Oregon. Timberman 42: 20-28.

"This study is concerned with one of these factors - the fire-weather conditions near ground level - on a single operation during the first summer following logging. These conditions were found to be more severe in the clear-cut area than in either the heavy or light partial cutting areas and more severe in the latter areas than in virgin timber."

Countryman, C.M. (U.S. Forest Service). 1956. Old-growth conversion also converts fire climate. Fire Control Notes 17: 15-19.

Partial cutting (thinning) increases wildfire severity, due to microclimate impacts, regardless of whether or how the slash debris is treated.

"Although the general relations between weather factors, fuel moisture, and fire behavior are fairly well known, the importance of these changes following conversion and their combined effect on fire behavior and control is not generally recognized. The term 'fireclimate,' as used here, designates the environmental conditions of weather and fuel moisture that affect fire behavior. It does not consider fuel created by slash because regardless of what forest managers do with slash, they still have to deal with the new fireclimate. In fact, the changes in wind, temperature, humidity, air structure, and fuel moisture may result in greater changes in fire behavior and size of control job than does the addition of more fuel in the form of slash."

"Conversion which opens up the canopy by removal of trees permits freer air movement and more sunlight to reach the ground. The increased solar radiation in turn results in higher temperatures, lower humidity, and lower fuel moisture. The magnitude of these changes can be illustrated by comparing the fireclimate in the open with that in a dense stand."

"A mature, closed stand has a fireclimate strikingly different from that in the open. Here nearly all of the solar radiation is intercepted by the crowns. Some is reflected back to space and the rest is converted to heat and distributed in depth through the crowns. Air within the stand is warmed by contact with the crowns, and the ground fuels are in turn warmed only by contact with the air. The temperature of fuels on the ground thus usually approximates air temperature within the stand."

"Temperature profiles in a dense, mixed conifer stand illustrate this process (fig. 2). By 8 o'clock in the morning, air within the crowns had warmed to 68° F. Air temperature near the ground was only 50°. By 10 o'clock temperatures within the crowns had reached 82° and, although the heat had penetrated to lower levels, air near the surface at 77° was still cooler than at any other level. At 2:00 p.m., air temperature within the stand had become virtually uniform at 87°. In the open less than one-half mile away, however, the temperature at the surface of pine litter reached 153° at 2:00 p.m."

"Because of the lower temperature and higher humidity, fuels within the closed stand are more moist than those in the open under ordinary weather conditions. Typically, when moisture content is 3 percent in the open, 8 percent can be expected in the stand."

"Moisture and temperature differences between open and closed stands have a great effect on both the inception and the behavior of fire. For example, fine fuel at 8-percent moisture content will require nearly one-third more heat for ignition than will the same fuel at 3-percent moisture content. Thus, firebrands that do not contain enough heat to start a fire in a closed stand may readily start one in the open."

"When a standard fire weather station in the open indicates a temperature of 85° F., fuel moisture of 4 percent, and a wind velocity of 15 m.p.h.--not unusual burning conditions in the West--a fire starting on a moderate slope will spread 4.5 times as fast in the open as in a closed stand. The size of the suppression job, however, increases even more drastically."

"Greater rate of spread and intensity of burning require control lines farther from the actual fire, increasing the length of fireline. Line width also must be increased to contain the hotter fire. Less production per man and delays in getting additional crews complicate the control problem on a fast-moving fire. It has been estimated that the size of the suppression job increases nearly as the square of the rate of forward spread. Thus, fire in the open will require 20 times more suppression effort. In other words, for each man required to control a surface fire in a mature stand burning under these conditions, 20 men will be required if the area is clear cut."

"Methods other than clear cutting, of course, may bring a less drastic change in fireclimate. Nevertheless, the change resulting from partial cutting can have important effects on fire. The moderating effect that a dense stand has on the fireclimate usually results in slow-burning fires. Ordinarily, in dense timber only a few days a year have the extreme burning conditions under which surface fires produce heat rapidly enough to carry the fire into the crowns. Partial cutting can increase the severity of the fireclimate enough to materially increase the number of days when disastrous crown fires can occur."

SNEP (**co-authored by U.S. Forest Service**). 1996. Sierra Nevada Ecosystem Project, Final Report to Congress: Status of the Sierra Nevada. Vol. I: Assessment summaries and management strategies. Davis, CA: University of California, Davis, Center for Water and Wildland Resources.

"Timber harvest, through its effects on forest structure, local microclimate, and fuel accumulation, has increased fire severity more than any other recent human activity."

Beschta, R.L.; Frissell, C.A.; Gresswell, R.; Hauer, R.; Karr, J.R.; Minshall, G.W.; Perry, D.A.; Rhodes, J.J. 1995. Wildfire and salvage logging. Eugene, OR: Pacific Rivers Council.

"We also need to accept that in many drier forest types throughout the region, forest management may have set the stage for fires larger and more intense than have occurred in at least the last few hundred years."

"With respect to the need for management treatments after fires, there is generally no need for urgency, nor is there a universal, ecologically-based need to act at all. By acting quickly, we run the risk of creating new problems before we solve the old ones."

"[S]ome argue that salvage logging is needed because of the perceived increased likelihood that an area may reburn. It is the fine fuels that carry fire, not the large dead woody material. We are aware of no evidence supporting the contention that leaving large dead woody material significantly increases the probability of reburn."

Chen, J., et al. (**co-authored by U.S. Forest Service**). 1999. Microclimate in forest ecosystem and landscape ecology: Variations in local climate can be used to monitor and compare the effects of different management regimes. BioScience 49: 288–297.

When moving from open forest areas, resulting from logging, and into dense forests with high canopy cover, "there is generally a decrease in daytime summer temperatures but an increase in humidity..."

The authors reported a 5° C difference in ambient air temperature between a closed-canopy mature forest and a forest with partial cutting, like a commercial thinning unit (Fig. 4b), and noted that such differences are even greater than the increases in temperature predicted due to anthropogenic climate change.

Dombeck, M. (U.S. Forest Service Chief). 2001. How Can We Reduce the Fire Danger in the Interior West. Fire Management Today 61: 5-13.

"Some argue that more commercial timber harvest is needed to remove small-diameter trees and brush that are fueling our worst wildlands fires in the interior West. However, small-diameter trees and brush typically have little or no commercial value. To offset losses from their removal, a commercial operator would have to remove large, merchantable trees in the overstory. Overstory removal lets more light reach the forest floor, promoting vigorous forest regeneration. Where the overstory has been entirely removed, regeneration produces thickets of 2,000 to 10,000 small trees per acre, precisely the small-diameter materials that are causing our worst fire problems. In fact, many large fires in 2000 burned in previously logged areas laced with roads. It seems unlikely that commercial timber harvest can solve our forest health problems."

Morrison, P.H. and K.J. Harma. 2002. Analysis of Land Ownership and Prior Land Management Activities Within the Rodeo & Chediski Fires, Arizona. Pacific Biodiversity Institute, Winthrop, WA. 13 pp.

Previous logging was associated with higher fire severity.

Donato DC, Fontaine JB, Campbell JL, Robinson WD, Kauffman JB, Law BE. 2006. *Science* 311: 352.

"In terms of short-term fire risk, a reburn in [postfire] logged stands would likely exhibit elevated rates of fire spread, fireline intensity, and soil heating impacts...Postfire logging alone was notably incongruent with fuel reduction goals."

Hanson, C.T., Odion, D.C. 2006. Fire Severity in mechanically thinned versus unthinned forests of the Sierra Nevada, California. In: Proceedings of the 3rd International Fire Ecology and Management Congress, November 13-17, 2006, San Diego, CA.

"In all seven sites, combined mortality [thinning and fire] was higher in thinned than in unthinned units. In six of seven sites, fire-induced mortality was higher in thinned than in unthinned units...Mechanical thinning increased fire severity on the sites currently available for study on national forests of the Sierra Nevada."

Platt, R.V., et al. 2006. Are wildfire mitigation and restoration of historic forest structure compatible? A spatial modeling assessment. Annals of the Assoc. Amer. Geographers 96: 455-470.

"Compared with the original conditions, a closed canopy would result in a 10 percent reduction in the area of high or extreme fireline intensity. In contrast, an open canopy [from thinning] has the opposite effect, increasing the area exposed to high or extreme fireline intensity by 36 percent. Though it may appear counterintuitive, when all else is equal open canopies lead to reduced fuel moisture and increased midflame windspeed, which increase potential fireline intensity."

Thompson, J.R., Spies, T.A., Ganio, L.M. (**co-authored by U.S. Forest Service**). 2007. Reburn severity in managed and unmanaged vegetation in a large wildfire. Proceedings of the National Academy of Sciences of the United States of America 104: 10743–10748.

"Areas that were salvage-logged and planted after the initial fire burned more severely than comparable unmanaged areas."

Cruz, M.G, and M.E. Alexander. 2010. Assessing crown fire potential in coniferous forests of western North America: A critique of current approaches and recent simulation studies. Int. J. Wildl. Fire. 19: 377–398.

The fire models used by the U.S. Forest Service falsely predict effective reduction in crown fire potential from thinning:

"Simulation studies that use certain fire modelling systems (i.e. NEXUS, FlamMap, FARSITE, FFE-FVS (Fire and Fuels Extension to the Forest Vegetation Simulator), Fuel Management Analyst (FMAPlus), BehavePlus) based on separate implementations or direct integration of Rothermel's surface and crown rate of fire spread models with Van Wagner's crown fire transition and propagation models are shown to have a significant underprediction bias when used in assessing potential crown fire behaviour in conifer forests of western North America. The principal sources of this underprediction bias are shown to include: (i) incompatible model linkages; (ii) use of surface and crown fire rate of spread models that have an inherent underprediction bias; and (iii) reduction in crown fire rate of spread based on the use of unsubstantiated crown fraction burned functions. The use of uncalibrated custom fuel models to represent surface fuelbeds is a fourth potential source of bias."

Thompson, J., and T.A. Spies (**co-authored by U.S. Forest Service**). 2010. Exploring Patterns of Burn Severity in the Biscuit Fire in Southwestern Oregon. Fire Science Brief 88: 1-6.

"Areas that burned with high severity...in a previous wildfire (in 1987, 15 years prior) were more likely to burn with high severity again in the 2002 Biscuit Fire. Areas that were salvage-logged and planted following the 1987 fire burned with somewhat higher fire severity than equivalent areas that had not been logged and planted."

Graham, R., et al. (**U.S. Forest Service**). 2012. Fourmile Canyon Fire Findings. Gen. Tech. Rep. RMRS-GTR-289. Fort Collins, CO: U.S. Department of Agriculture, Forest Service, Rocky Mountain Research Station. 110 p.

Thinned forests "were burned more severely than neighboring areas where the fuels were not treated", and 162 homes were destroyed by the Fourmile Canyon Fire (see Figs. 45 and 46).

DellaSala et al. (2013) (letter from over 200 scientists):

"Numerous studies also document the cumulative impacts of post-fire logging on natural ecosystems, including...accumulation of logging slash that can add to future fire risks..."

DellaSala et al. (2015) (letter from over 200 scientists):

"Post-fire logging has been shown to eliminate habitat for many bird species that depend on snags, compact soils, remove biological legacies (snags and downed logs) that are essential in supporting new forest growth, and spread invasive species that outcompete native vegetation and, in some cases, increase the flammability of the new forest. While it is often claimed that such logging is needed to restore conifer growth and lower fuel hazards after a fire, many studies have shown that logging tractors often kill most conifer seedlings and other important re-establishing vegetation and actually increases flammable logging slash left on site. Increased chronic sedimentation to streams due to the extensive road network and runoff from logging on steep slopes degrades aquatic organisms and water quality."

North, M.P., S.L. Stephens, B.M. Collins, J.K. Agee, G. Aplet, J.F. Franklin, and P.Z. Fule (**coauthored by U.S. Forest Service**). 2015. Reform forest fire management. Science 349: 1280-1281.

"...fire is usually more efficient, cost-effective, and ecologically beneficial than mechanical treatments."

Bradley, C.M. C.T. Hanson, and D.A. DellaSala. 2016. Does increased forest protection correspond to higher fire severity in frequent-fire forests of the western USA? Ecosphere 7: article e01492.

In the largest study on this subject ever conducted in western North American, the authors found that the more trees that are removed from forests through logging, the higher the fire severity overall:

"We investigated the relationship between protected status and fire severity using the Random Forests algorithm applied to 1500 fires affecting 9.5 million hectares between 1984 and 2014 in pine (*Pinus ponderosa*, *Pinus jeffreyi*) and mixed-conifer forests of western United States, accounting for key topographic and climate variables. We found forests with higher levels of protection [from logging] had lower severity values even though they are generally identified as having the highest overall levels of biomass and fuel loading."

Lesmeister, D.B., et al. (**co-authored by U.S. Forest Service**). 2019. Mixed-severity wildfire and habitat of an old-forest obligate. Ecosphere 10: Article e02696.

Denser, older forests with high canopy cover had lower fire severity.

Dunn, C.J., et al. 2020. How does tree regeneration respond to mixed-severity fire in the western Oregon Cascades, USA? Ecosphere 11: Article e03003.

Forests that burned at high-severity had lower, not higher, overall pre-fire tree densities.

Meigs, G.W., et al. (**co-authored by U.S. Forest Service**). 2020. Influence of topography and fuels on fire refugia probability under varying fire weather in forests of the US Pacific Northwest. Canadian Journal of Forest Research 50: 636-647.

Forests with higher pre-fire biomass are more likely to experience low-severity fire.

Moomaw et al. (2020) (letter from over 200 scientists:

https://johnmuirproject.org/2020/05/breaking-news-over-200-top-u-s-climate-and-forest-scientists-urge-congress-protect-forests-to-mitigate-climate-crisis/):

"Troublingly, to make thinning operations economically attractive to logging companies, commercial logging of larger, more fire-resistant trees often occurs across large areas. Importantly, mechanical thinning results in a substantial net loss of forest carbon storage, and a net increase in carbon emissions that can substantially exceed those of wildfire

emissions (Hudiburg et al. 2013, Campbell et al. 2012). Reduced forest protections and increased logging tend to make wildland fires burn *more* intensely (Bradley et al. 2016). This can also occur with commercial thinning, where mature trees are removed (Cruz et al. 2008, Cruz et al. 2014). As an example, logging in U.S. forests emits 10 times more carbon than fire and native insects combined (Harris et al. 2016). And, unlike logging, fire cycles nutrients and helps increase new forest growth."

Moomaw et al. (2021) (letter from over 200 scientists: https://bit.ly/3BFtIAg):

"[C]ommercial logging conducted under the guise of "thinning" and "fuel reduction" typically removes mature, fire-resistant trees that are needed for forest resilience. We have watched as one large wildfire after another has swept through tens of thousands of acres where commercial thinning had previously occurred due to extreme fire weather driven by climate change. Removing trees can alter a forest's microclimate, and can often increase fire intensity. In contrast, forests protected from logging, and those with high carbon biomass and carbon storage, more often burn at equal or lower intensities when fires do occur."

Lesmeister, D.B., et al. (**co-authored by U.S. Forest Service**). 2021. Northern spotted owl nesting forests as fire refugia: a 30-year synthesis of large wildfires. Fire Ecology 17: Article 32.

More open forests with lower biomass had higher fire severity, because the type of open, lower-biomass forests resulting from thinning and other logging activities have "hotter, drier, and windier microclimates, and those conditions decrease dramatically over relatively short distances into the interior of older forests with multi-layer canopies and high tree density..."

Hanson, C.T. 2021. Is "Fuel Reduction" Justified as Fire Management in Spotted Owl Habitat? Birds 2: 395-403.

Thinning followed by burning and post-fire logged areas had higher overall fire severity.

"Within the forest types inhabited by California Spotted Owls, high-severity fire occurrence was not higher overall in unmanaged forests and was not associated with the density of pre-fire snags from recent drought in the Creek Fire, contrary to expectations under the fuel reduction hypothesis. Moreover, fuel-reduction logging in California Spotted Owl habitats was associated with higher fire severity in most cases. The highest levels of high-severity fire were in the categories with commercial logging (post-fire logging, private commercial timberlands, and commercial thinning), while the three categories with lower levels of high-severity fire were in forests with no recent forest management or wildfire, less intensive noncommercial management, and unmanaged forests with re-burning of mixed-severity wildfire, respectively."

Hanson, C.T. 2022. Cumulative severity of thinned and unthinned forests in a large California wildfire. Land 11: Article 373.

Thinning followed by burning increases overall fire severity.

"Using published data regarding the percent basal area mortality for each commercial thinning unit that burned in the Antelope fire, combined with percent basal area mortality due to the fire itself from post-fire satellite imagery, it was found that commercial thinning was associated with significantly higher overall tree mortality levels (cumulative severity)."

Baker, B.C., and C.T. Hanson. 2022. Cumulative tree mortality from commercial thinning and a large wildfire in the Sierra Nevada, California. Land 11: Article 995.

Thinning followed by burning increases overall fire severity.

"Similar to the findings of Hanson (2022) in the Antelope Fire of 2021 in northern California, in our investigation of the Caldor Fire of 2021 we found significantly higher cumulative severity in forests with commercial thinning than in unthinned forests, indicating that commercial thinning killed significantly more trees than it prevented from being killed in the Caldor Fire...Despite controversy regarding thinning, there is a body of scientific literature that suggests commercial thinning should be scaled up across western US forest landscapes as a wildfire management strategy. This raises an important question: what accounts for the discrepancy on this issue in the scientific literature? We believe several factors are likely to largely explain this discrepancy. First and foremost, because most previous research has not accounted for tree mortality from thinning itself, prior to the wildfire-related mortality, such research has underreported tree mortality in commercial thinning areas relative to unthinned forests. Second, some prior studies have not controlled for vegetation type, which can lead to a mismatch when comparing severity in thinned areas to the rest of the fire area given that thinning necessarily occurs in conifer forests but unthinned areas can include large expanses of non-conifer vegetation types that burn almost exclusively at high severity, such as grasslands and chaparral. Third, some research reporting effectiveness of commercial thinning in terms of reducing fire severity has been based on the subjective location of comparison sample points between thinned and adjacent unthinned forests. Fourth, reported results have often been based on theoretical models, which subsequent research has found to overestimate the effectiveness of thinning. Last, several case studies draw conclusions about the effectiveness of thinning as a wildfire management strategy when the results of those studies do not support such a conclusion, as reviewed in DellaSala et al. (2022)." (internal citations omitted)

DellaSala, D.A., B.C. Baker, C.T. Hanson, L. Ruediger, and W.L. Baker. 2022. Have western USA fire suppression and megafire active management approaches become a contemporary Sisyphus? Biological Conservation 268: Article 109499.

Thinning followed by burning increases overall fire severity.

With regard to a previous U.S. Forest Service study claiming that commercial thinning effectively reduced fire severity in the large Wallow fire of 2011 in Arizona, DellaSala et al. (2022, Section 5.1) conducted a detailed accuracy check and found that the previous analysis had dramatically underreported high-severity fire in commercial thinning units, and forests with commercial thinning in fact had higher fire severity, overall.

DellaSala et al. (2022, Section 5.2) also reviewed several U.S. Forest Service studies relied upon by Prichard et al. (2021) for the claim that commercial thinning is an effective fire management approach and found that the actual results of these cited studies did not support that conclusion.

Bartowitz, K.J., et al. 2022. Forest Carbon Emission Sources Are Not Equal: Putting Fire, Harvest, and Fossil Fuel Emissions in Context. Front. For. Glob. Change 5: Article 867112.

The authors found that logging conducted as commercial thinning, which involves removal of some mature trees, substantially increases carbon emissions relative to wildfire alone, and commercial thinning "causes a higher rate of tree mortality than wildfire."

Evers, C., et al. 2022. Extreme Winds Alter Influence of Fuels and Topography on Megafire Burn Severity in Seasonal Temperate Rainforests under Record Fuel Aridity. Fire 5: Article 41.

The authors found that dense, mature/old forests with high biomass and canopy cover tended to have lower fire severity, while more open forests with lower canopy cover and less biomass burned more severely.

USFS (U.S. Forest Service) (2022). Gallinas-Las Dispensas Prescribed Fire Declared Wildfire Review. U.S. Forest Service, Office of the Chief, Washington, D.C.

Thinning followed by burning caused a massive fire that destroyed communities.

The thinning reduced canopy cover and increased growth of combustible grasses, then the pile burning caused a huge wildfire that spread rapidly through the thinned forests before destroying many homes.

Baker, W.L., C.T. Hanson, M.A. Williams, and D.A. DellaSala. 2023. Countering Omitted Evidence of Variable Historical Forests and Fire Regime in Western USA Dry Forests: The Low-Severity-Fire Model Rejected. Fire 6: Article 146.

A pattern of omissions of peer-reviewed, published reply articles, which refuted and discredited U.S. Forest Service response articles, created a "falsification" of the scientific record regarding historical forest density and fire regimes. The corrected record shows that historical forests were much denser on average than assumed by the Forest Service and were shaped by mixed-severity fire, not merely low-severity fire.

Current Science Indicates that Mechanical Thinning Emits Far More Carbon into the Atmosphere than Wildfire Alone, Exacerbating Climate Change

In dry forests of the western U.S., even modest "thinning" operations emit 3 times more CO2 into the atmosphere per acre than does wildfire alone, even if the assumption is made that thinning will curb wildfire intensity (Campbell et al. 2012). Even in the largest and most intense wildfires in dry forest ecosystems, only 1.2% of tree carbon is actually consumed and emitted (Harmon et al. 2022), which is far less carbon removal than even the lightest thinning of smaller trees. Based on the analysis in Ingerson (2007), less than one-fifth of the carbon in trees removed from forests through logging ends up in a wood product like dimensional lumber—the remainder ends up in the atmosphere almost immediately, mostly burned for dirty energy in biomass facilities or as hog fuel at lumber mills (e.g., branches, tree tops, bark, round parts, mill residues).

An EIS Must Be Prepared Due to Impacts to Spotted Owls

Current research confirms severe adverse impacts to spotted owls from post-fire logging, and neutral or positive effects from big wildfires in the absence of post-fire logging (Hanson et al. 2018, Lee 2020, Hanson et al. 2021). The U.S. Fish and Wildlife Service recently proposed (see attached 60-day comments on the proposed listing, which we incorporate herein by reference) to list the California spotted owl as threatened in the Sierra Nevada, and noted that mechanical thinning has an adverse impact on the owls. An EIS must be prepared to analyze these impacts.

An EIS Must Be Prepared to Address the Increased Tree Mortality Caused by Thinning

The Forest Service fails to meaningfully address or analyze dissenting science that contradicts the Forest Service's claim that mechanical thinning effectively curbs climate-driven wildfires and protects community safety. The agency must fully consider alternatives that could better accomplish the primary stated objectives of community protection from wildfires, based on the evidence presented above.

Moreover, the Forest Service has recently improperly relied on a Forest Service study, North et al. (2022), that has been thoroughly discredited and has been found to represent a "falsification of the scientific record" (Baker et al. 2023).

First, North et al. (2022) relies on previous studies by Collins and Stephens, which reported that there were only 20 to 30 trees per acre in historical Sierra Nevada forests, based on circa 1911 Forest Service field surveys. However, as we found in Baker et al. (2018), the Collins and Stephens work omitted the small-tree data in those historical datasets and failed to use correction factors that the Forest Service itself, a century ago, repeatedly stated were needed to avoid severe underestimations of forest density. The surveys were based on visually estimated distance from the transect line, but surveyors consistently overestimated distance (e.g., they would see 30 or 40 feet to their left and right but would assume they were seeing 66 feet left and right), causing a huge underestimation of forest density. Our findings in Baker et al. (2018) are uncontested by the Forest Service.

Second, North et al. (2022) misleadingly claimed that "current" forests have 150 to 200 trees per acre, but inexplicably used data from 2011 to represent supposed "current" conditions, and failed to mention that over 90% of their study areas have burned in mixed-intensity wildfires since 2011, and that a large portion of the live trees that existed a decade ago are now snags and downed logs.

The bottom line is that North et al. (2022) severely underreported historical forest density by using previous historical density estimates that have been discredited and superseded, and overreported current live tree forest density by using 2011 as their "current" condition, despite the fact that fire and drought since 2011 have dramatically reduced live tree density in their study areas.

Further, studies that have claimed success of such projects on reducing bark beetle mortality generally do not consider the treatment-caused mortality when considering the concept of a successful treatment. For instance, Fettig et al (2012) examined the effect on bark beetle-induced tree mortality of various levels of thinning in comparison to unthinned areas in mixed-conifer forests in the Sierra Nevada. While they stated that "[i]n the present study, bark beetle-caused tree mortality was relatively low the decade after thinning, never reaching a level that would be considered epidemic for either P. jeffreyi or P. ponderosa..." the authors did not consider the initial mortality event caused by the thinning treatment itself. Their measure of success was whether the level of tree mortality in thinned stands was less than that in the unthinned stands, but apparently mortality was only significant to success if caused by bark beetles. When analyzing the data they present, it is actually quite simple to glean that the overall mortality (i.e. mortality from thinning plus mortality from subsequent bark beetles) in the three thinning treatments was substantial (109 – 289 trees killed per hectare on average) compared to the overall mortality in the unthinned stands (approximately 13 trees killed per hectare on average). Granted, the number of trees killed by bark beetles was slightly lower in the thinning units (3 – 11 trees killed per hectare on average) compared to the unthinned stand (13 trees killed per hectare on average), but this pales in comparison to overall number of trees killed due to the thinning itself (see Figure 1). Another way to view this is, approximately 289 trees per hectare

were killed in the most intensive treatment by the thinning itself in order to prevent 10 trees from being killed in the future by bark beetles.

Six et al. (2014) notes a similar pattern:

"Although more trees were killed overall in control units during the outbreak, all controls still retained a greater number of residual mature trees than did thinned stands as they entered the post-outbreak phase."

And a separate study in ponderosa pine forests in the Black Hills similarly demonstrated that far more trees were killed through the actual thinning process than through a subsequent bark beetle outbreak that was more severe than that experienced in the study by Fettig et al. (2012). Negron et al (2017) examined stands in which the overall mortality (again, mortality caused by thinning plus mortality caused by bark beetles) was 242.6 trees killed per acre on average in thinned stands compared to 87.7 trees killed per acre in unthinned stands. As with other similar studies, the treatment was the primary source of mortality in the stand rather than bark beetles. By the end of the outbreak, not only were there more trees in the unthinned stands (203.2 trees per acre on average) compared to the thinned stands (55 trees per acre on average) as well as more basal area (which could be considered a proxy for both biomass and carbon storage; 67.8 square fee per acre compared to 32.3 square feet per acre).

In Sierra Nevada mixed-conifer and ponderosa pine forests after the major drought occurring approximately 2012-2017, Restaino et al. (2019) reported, in Figures 3 and 4, mixed effects of increasing forest basal area on tree mortality from drought and native bark beetles, with no clear relationship. Restaino et al. (2019), in Figure 5, reported that thinned forests had approximately the same or higher tree mortality from drought/beetles compared to unthinned forests for three of the four conifer species studied. Only one of the four conifer species studied, ponderosa pine, had slightly lower probability of mortality in thinned forests than in unthinned forests, but the difference was only 15% on average, while Figure 2a of the study showed that thinning itself killed about 35% of the forest basal area before the drought occurred; thus thinning once again killed more trees than it prevented from being killed, even for the one conifer species out of four for which the thinned areas had somewhat lower probability of tree mortality.

North et al. (2022) fails to divulge or disclose the fact that mechanical thinning, conducted ostensibly to reduce stand densities and reduce competition-related tree mortality, kills far more trees than it prevents from being killed.

The EA Fails to Consider a Reasonable Range of Alternatives

Based on the foregoing, the EA failed to fully and meaningfully consider a reasonable range of alternatives, including an alternative that would focus on defensible space pruning on national forest lands within 100 feet of private properties abutting the national forest boundary (as well as providing information to property owners about home hardening to increase the fire safety of their homes), while conducting prescribed fire and allowing managed wildfire—without pre-fire

or post-fire mechanical thinning or other tree removal—instead of various forms of mechanical thinning in the remainder of the project.

Sincerely,

Chad Hanson, Ph.D., Ecologist John Muir Project (Lead Objector) P.O. Box 897 Ridgecrest, CA 93556 530-273-9290

cthanson1@gmail.com

Josh Hart, Director Feather River Action!

John Preschutti, Director Plumas Forest Project